**RESEARCH ARTICLE** 



# Convenient Site Selection of a Floating PV Power Plant in Türkiye by using GIS-Fuzzy Analytical Hierarchy Process

Fatih Karipoğlu<sup>1</sup> · Kemal Koca<sup>2,3</sup> · Esra İlbahar<sup>4</sup>

Received: 26 January 2023 / Accepted: 9 February 2024 © The Author(s) 2024

### Abstract

Floating photovoltaics (FPVs) are appearing as a promising and an alternative renewable energy opinion in which PV panels are mounted on floating platforms in order to produce electricity from renewable energy on water such as seas, dams, rivers, oceans, canals, fish farms, and reservoirs. So far, such studies related to the body knowledge on financial, technical, and environmental aspects of installation of FPV have not been performed in Turkey while expanding steadily in other countries. In this study, suitable site selection for installation of FPV power plants on three lakes in Turkey was studied by performing geographic information system (GIS) and the fuzzy analytic hierarchy process (FAHP) as multi-criteria decision-making (MCDM) method. This detailed study revealed that the criterion of global horizontal irradiance (GHI) was determined as the most crucial criterion for the installation of FPV on Beysehir Lake, Lake of Tuz, and Van Lake. Additionally, it was clearly seen that the Beysehir Lake had the highest value approximately 52% among other lakes for installation, that is why Beysehir Lake is selected as the best option for installation of an FPV system with this multi-criteria approach.

Keywords Floating PV systems · GIS · FAHP · Turkey

# Introduction

Recently, many countries have determined the transition from fossil fuels to renewable energy sources as a crucial step towards reducing the negative effects of climate change and addressing the energy challenges (Owusu and Asumadu 2016). Hence, new targets and strategies have been determined by governments allocating a big role to renewable energy in their gross energy consumption. In this regard, the installation of renewable energy including

Responsible Editor: Philippe Garrigues

Kemal Koca kemal.koca@agu.edu.tr

- <sup>1</sup> Department of Energy Systems Engineering, Izmir Institute of Technology, Izmir, Türkiye
- <sup>2</sup> Department of Mechanical Engineering, Abdullah Gül University, 38080 Kayseri, Türkiye
- <sup>3</sup> KOCA Research Group, Abdullah Gül University, 38080 Kayseri, Türkiye
- <sup>4</sup> Department of Industrial Engineering, Yıldız Technical University, Istanbul, Türkiye

photovoltaic power plants and wind farms gained great reputation in the landscapes.

Particularly, energy production produced from photovoltaics and thermal systems is gradually expanding all over the world since the utilization of sunlight is free and greenhouse gasses are not released during their operation. Therefore, they are expected to play a pivotal role in terms of energy transition (Oliveira and Stokkermans 2020). On the other hand, some studies indicated a few drawbacks of solar energy technology since toxic chemicals may be released to the environment because of PV cells (Gunerhan et al. 2008; Aman et al. 2015). Furthermore, large-scale installation of a solar energy power plant requires a massive land surface. This situation may trigger loss of habitat because of deforestation and may also yield to the utilization of chemical materials to clean solar panels, bird mortality, and visual pollution (De Marco et al. 2014; Walston et al. 2016; Gasparatos et al. 2017). Therefore, novel technologies and alternative locations for installation of a solar power plant have been explored in order to overcome the constraints such as space limitation or deforestation. With this purpose, floating photovoltaic (FPV) systems have recently entered our life as a new concept in electricity production. The main objective of this recent development is to change the solar panels from ground and roof mounted types to FPV systems on inland water bodies including lakes and reservoirs. Water-based electricity production from solar power plants can lighten the pressures on land by decreasing conflicts in conjunction with other land utilization necessities. Furthermore, more energy can be revealed rather than traditional land PV panels since the evaporation process on the back of PV panels may increase lower PV cells temperature, resulting in higher efficiency (Sahu et al. 2016; Singh et al. 2019). The water loss in the reservoirs and lakes can be hindered thanks to these alternatives (Redon et al. 2014).

A considerable growth in the spread of FPV plants worldwide has been monitored over the past few years with installed capacity ranging from 10 MWp in 2014 to 2.6 GWp in 2020 (Sanchez et al. 2021). According to estimation performed by the World Bank (2019), the global potential of FPV is important (nearly 400 GWp), and numerous countries tend to invest in FPV technologies because of growing interest (Pouran 2018). Nonetheless, several aspects remain mostly understudied owing to their novelty of concept and early phase of spread and development. In particular, identification of suitable site for FPV plants deployment is an emerging requirement since FPV planners face a few challenges including the contribution to economic growth by minimizing environmental risk (e.g., visual impact) and suppressing the conflicts with other stakeholders (Kermagoret et al. 2016; Rudolph 2014).

Regarding the site selection, land-based solar PV systems were studied in the literature. One pioneered study on suitable site selection of solar PV was performed in 2011 (Charabi and Gastli 2011). They identified regions in Oman that would be suitable for the installation of solar PV plants using a GIS-based spatial fuzzy multicriteria evaluation method. After examining nine subcriteria and three main criteria, 0.5% of the research area was determined to be extremely appropriate for solar PV investment. A potential position for the installation of solar PV plants in Cartagena, which is located in southeast Spain, was obtained by combining the GIS and AHP methods (Sánchez-Lozano et al. 2013). Based on the analysis results, the primary consideration for selecting a solar PV site was found to be location. The two most important sub-criteria for establishing solar PV plants were determined to be the solar irradiation and the plant's distance from the power lines. Al-Shammari et al. (2021) claimed that population density and reduction in carbon emissions had the lowest weights, while sun radiation and average temperature had the highest weights. Weights obtained by AHP analysis were used in the technique for order reported by similarity to ideal solution (TOPSIS) approach to choose the optimal site among 17 different options. Apart from studies based upon land PV power, the suitable site selection was performed for hybrid energy systems. Wu et al. (2014) created a two-stage framework for the offshore hybrid wind-photovoltaic-seawater pumped storage site selection using a hybrid MCDM technique. Four exclusion criteria were developed in order to guarantee that the natural resources of the assessed site meet the minimal requirements of the offshore hybrid wind-PV-SPS system units. A suitable site selection for hybrid renewable energy systems including wind, solar, and wave energies in the Red Sea was studied by employing the combination of GIS and AHP (Eshra and Amin 2020). The best location for installing a hybrid energy system was found to be inside Saudi Arabia's boundaries, northwest of the Red Sea. Nyoni et al. (2021) identified hydropower reservoirs for merging hybrid-connected onshore wind and FPV systems in Zambia using a multi-criteria approach based on ranking. Based on the reservoir's surface area, capacity factor, distance from the grid, and distance from the protected zone, 14 hydroelectric reservoirs were screened. The majority of the research for site selection in the literature was carried out by using AHP-based methodologies, and some of the research is tabulated in Table 1.

Apart from the studies in the literature, factors influencing location selection for conventional PV (CPV) are compared to the factors influencing location selection for FPV to assess differences between them clearly and the findings are presented in Table 2.

In the literature, studies on solar panel implementation were performed with various MCDM techniques including analytic network process (ANP) (Saaty 2004), AHP (Saaty 2008), TOPSIS (Hwang and Yoon 1981), fuzzy sets (Zadeh 1996), weighted aggregated sum product assessment (WASPAS) (Zavadskas et al. 2012), VIKOR (Tzeng and Huang 2011), PROMETHEE (Behzadian et al. 2010), and ELECTRE (Roy 1968). In this study, weights of the criteria, which are used as inputs in GIS, are calculated by using fuzzy AHP. AHP method has several advantages over other ranking methods. For instance, AHP method minimizes cognitive errors by making pairwise comparisons of multiple attributes. Moreover, the pairwise comparisons can be made by using not only quantitative indices but also qualitative indices (Song and Kang 2016). That is why it has been utilized in the literature for different strategic decisions such as site selection for various energy types, resource allocation, and so on. Since it is a scientific procedure with such

Renewable energy sources	Applied methodology	Location	References
Floating wave-wind	GIS and AHP	Greece	Vasileiou et al. (2017)
Floating wave-wind	GIS-based AHP-fuzzy OWA	China	Zhou et al. (2022)
Wind-solar PV	Ideal matter-element extension method	China	Yun-na et al. (2013)
Solar PV	GIS-based fuzzy	Turkey	Akinci and Özalp (2022)
Solar PV	GIS and AHP	Serbia	Doljak and Stanojević (2017)
Floating wind	AHP	Turkey	Caceoğlu et al. (2022)
Floating PV	GIS-based AHP and GIS-based TOPSIS	Italy	Di Grazia and Tina (2023)
Solar PV	GIS-based fuzzy	Iran	Hooshangi et al. (2023)
Floating PV	GIS	USA	Spencer et al. (2018)
Wind-solar PV	GIS and fuzzy	Mauritius	Dhunny et al. $(2019)$
Solar PV	GIS and AHP	Cyprus	Georgiou and Skarlatos (2016)
Solar PV	GIS	Malaysia	Sabo et al. (2016)

Table 1	Literature stud	ies on land	-/floating-based	l renewable energy	sources

Table 2Location influencingfactors for FPV and CPV

Aspect	Impact	FPV	CPV	
Stormwater infrastructure	Soil erosion	-	Necessary	
Employment	Positive	Appearing	Appearing	
Waste	Contamination and pollution	Required	Required	
Site access	Deforestation	May exist	May exist	
Site access	Traffic in the region	May increase	May increase	
Bird collision with panels	Bird mortality	May exist	May exist	
Sunlight blocking	Depletion of water quality	Appear on lakes	-	
Deforestation	Alteration in microclimate	-	May occur	
Noise	Disturb wildlife	May exist	May exist	
CO <sub>2</sub> saving	Positive	Existent	Existent	
Energy	Positive	Existent	Existent	
Visual pollution	Discomfort	May exist	May exist	
Utilizing chemicals	Pollution and contamination	NA	May exist	

NA not available

advantages, there are several studies in the literature that utilize the outputs of AHP in GIS. For instance, both Raza et al. (2023) and Rekik and Alimi (2023) determined the suitable sites for solar and wind energy by using both AHP method and GIS, whereas Ali et al. (2023) used the combination of GIS and AHP to identify the optimal site for off-river pumped hydro energy storage. Günen (2021) and Demir et al. (2023) used both GIS and AHP methods to determine suitable sites for large-scale PV farms. In addition, Islam et al. (2023), Colak et al. (2020), and Ruiz et al. (2020) also utilized the combination of AHP method and GIS to find the optimal location for solar energy plants. As it can be seen from the literature, AHP is a scientific procedure that is commonly utilized for different strategic decisions. If these studies are further examined, it can be seen that the size of study area is different but the combination of AHP and GIS is successfully applied. In addition, in order to obtain more precise results, fuzzy extension of AHP is utilized in this study. Fuzzy AHP provides more precise results by enabling decision makers to represent the uncertainty related to the nature of the decision-making process. For this reason, fuzzy sets are also commonly used along with GIS in the context of various energy problems on this scale in the literature (Asakereh et al. 2017; Taoufik & Fekri 2023; Sambiani et al. 2023; Gil-García et al. 2022; Dehshiri & Firoozabadi 2023; Aghaloo et al. 2023).

That is why this study utilized such a multi-criteria decision support methodology for suitable site selection of FPV power plants. Several areas for FPV installation were determined by utilizing GIS which enabled multiple layers of data by superimposing and identifying relations among them. In this respect, relative importance of evaluation criteria for FPV site selection was determined through pairwise comparisons of AHP. Because of the accurate foresight and estimation capability of installation of a power plant, GIS and AHP have been extensively employed from the past to the present especially for onshore or offshore renewables. However, there were rare studies on FPV in Turkey. Moreover, no studies have been reported about suitable site selection for FPV in Turkey. In this regard, it can be said as the novelty of this study that it will be a pioneering study in terms of installation of FPV in Turkey. Hereby, it is foreseen that this detailed study will fill a gap in the related literature by making essential contributions. Additionally, stakeholders, national authorities, and energy planners can make investment decisions and plans by using this study to identify suitable locations for FPV power plant installation.

The remainder of the paper was organized as follows: Material and methods, including the fundamental information on AHP and GIS, are presented in the "Material and methods" section. The application steps and the results of suitable site selection analysis for FPV are provided in the "Results and discussion" section. Finally, discussion and conclusions are provided in the last section of the paper.

# **Material and methods**

In order to determine the suitable sites for floating PV power plants by employing GIS and fuzzy AHP, initially, fundamentals on fuzzy AHP and GIS must be discussed.

#### **Fuzzy AHP**

AHP, proposed by Saaty (1977), is one of the most commonly used MCDM methods in the literature. Different versions of this method, which can be adopted to a fuzzy environment, were introduced by Laarhoven snd Pedrycz (1983) and then by Buckley (1985). Although the calculation steps of the fuzzy AHP methods proposed in the literature might be different, the common goal of all is to perform pairwise comparisons with a scale that better represents the human judgments. In this study, the fuzzy AHP method developed by Buckley will be utilized. The difference of Buckley's approach is that the geometric mean method is employed in the fuzzy environment while obtaining the weights of the criteria. The application steps of the fuzzy AHP method can be listed as follows (Buckley 1985; Chen and Hwang 1992):

Step 1: A hierarchical structure is created for criteria and alternatives, and while creating this hierarchy, common criteria are grouped together as much as possible.

Step 2: After the hierarchy is created, criteria, sub-criteria, and alternatives are evaluated by pairwise comparison using linguistic terms. In Eq. (1), the pairwise comparison matrix ( $P_i$ ) of the expert is given. The elements of this matrix,  $p_{ij}$ , correspond to linguistic terms and show the importance of the *i*<sup>th</sup> criterion according to the *j*<sup>th</sup> criterion.

$$\widetilde{P}_{i} = \begin{vmatrix} 1 & \widetilde{p}_{12} \dots & \widetilde{p}_{1n} \\ \widetilde{p}_{21} & 1 \dots & \widetilde{p}_{2n} \\ \vdots & \vdots \vdots \vdots & \vdots \\ \vdots & \vdots \vdots \vdots & \vdots \\ \widetilde{p}_{n1} & \widetilde{p}_{n2} & \dots 1 \end{vmatrix}$$
(1)

The pairwise comparison matrix given in Eq. (1) and consisting of linguistic data is converted into triangular fuzzy numbers (TFNs) using the scale given in Table 3. The representation of the pairwise comparison matrix with TFNs is given in Eq. (2) (Hsieh et al. 2004; Cebi and Ilbahar 2021).

Table 3 Linguistic scale and corresponding TFNs

Linguistic term	Abbreviation	Fuzzy number
Absolutely unimportant	AU	(1/9, 1/9, 1/7)
Very unimportant	VU	(1/9, 1/7, 1/5)
Unimportant	U	(1/7, 1/5, 1/3)
Slightly unimportant	SU	(1/5, 1/3, 1)
Equally important	EI	(1, 1, 3)
Slightly important	SI	(1, 3, 5)
Important	Ι	(3, 5, 7)
Very important	VI	(5, 7, 9)
Absolutely important	AI	(7, 9, 9)

$$\widetilde{P}_{i} = \begin{vmatrix} 1 & (p_{12}^{l}, p_{12}^{m}, p_{12}^{u}) & \dots & (p_{1n}^{l}, p_{1n}^{m}, p_{1n}^{u}) \\ (p_{21}^{l}, p_{21}^{m}, p_{21}^{u}) & 1 & \dots & (p_{2n}^{l}, p_{2n}^{m}, p_{2n}^{u}) \\ \vdots & \vdots & \vdots & \vdots \\ (p_{n1}^{l}, p_{n1}^{m}, p_{n1}^{u}) (p_{n2}^{l}, p_{n2}^{m}, p_{n2}^{u}) & \dots & 1 \end{vmatrix}$$
(2)

Step 3: After the consistency analysis of these pairwise comparison matrices are made, a co-decision matrix is obtained by using aggregation operations. After calculating the fuzzy geometric mean value for each row of the co-decision matrix as in Eq. (3), the fuzzy weights are calculated with the help of Eq. (4).

$$\widetilde{r}_i = \left(\widetilde{p}_{i1} \otimes \widetilde{p}_{i2} \otimes \dots \otimes \widetilde{p}_{in}\right)^{1/n} \tag{3}$$

$$\widetilde{w}_i = \widetilde{r}_i \otimes (\widetilde{r}_1 + \widetilde{r}_2 + \dots + \widetilde{r}_n)^{-1}$$
(4)

By using the fuzzy weights obtained in this step, the calculation procedure can be continued, as well as the crisp weights can be obtained by using the defuzzification formula given in Eq. (6).

Step 4: In this step, the fuzzy weights obtained in step 3 and the fuzzy performance evaluations of the alternatives are combined using Eq. (5), and the total scores of the alternatives are obtained.

$$\widetilde{S}_{i} = \sum_{j=1}^{n} \widetilde{w}_{j} \widetilde{r}_{ij}, \forall i$$
(5)

Step 5: The total scores obtained as fuzzy numbers of the alternatives are defuzzified using Eq. (6).

$$NS_{i} = \frac{\left(S_{i}^{u} - S_{i}^{l}\right) + \left(S_{i}^{m} - S_{i}^{l}\right)}{3} + S_{i}^{l}, \forall i$$
(6)

Step 6: By normalizing the total scores obtained using Eq. (7), the best alternative can be decided (Cebi and Ilbahar 2021).

$$NS_i^n = \frac{NS_i}{\sum_{i=1}^N NS_i}, \forall i$$
(7)

### **Geographical information systems**

GIS is a tool to visualize the data, and it has gained more reputation in the last decade in energy projects. For solving complex problems of suitable site selection, GIS could be a suitable way to proceed (Öztürk and Karipoğlu 2022a, 2022b). As it can be used to examine the effect of several geographic criteria, GIS is intensively used for the determination of suitable regions. This study used the GIS software as a main analysis tool, and the ArcGIS version was utilized to investigate the suitable locations for FPV.

In order to obtain the suitability map layer, the data processed in the GIS software should be categorized by assigning the same points. Thus, the detection of best and worst suitable regions can be done easily. The rationale of scoring stated by the reviewer is carried out

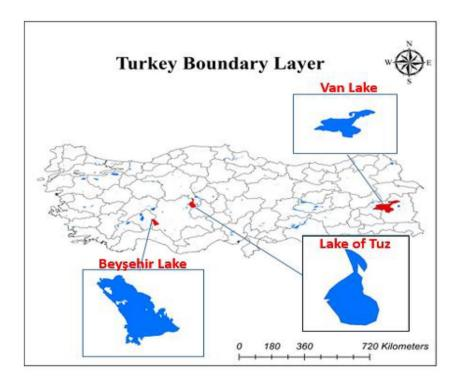


Fig. 1 Geographical locations of study areas

Table 4Aggregated pairwisecomparison of main criteria forsolar FPV systems

Main criteria	Technical criteria	Environmental and social criteria	Accessibility criteria
Technical criteria	(1.00, 1.00, 1.00)	(2.37, 3.00, 5.52)	(2.14, 3.50, 5.81)
Environmental and social criteria	(0.18, 0.33, 0.42)	(1.00, 1.00, 1.00)	(0.53, 0.80, 2.14)
Accessibility criteria	(0.17, 0.29, 0.47)	(0.47, 1.25, 1.90)	(1.00, 1.00, 1.00)

# Table 5Aggregated pairwisecomparison of technical criteriafor solar FPV systems

Technical criteria	Global horizontal irradiance	Elevation	Surface area	
Global horizontal irradiance	(1.00, 1.00, 1.00)	(4.36, 6.43, 8.14)	(4.43, 6.87, 8.00)	
Elevation	(0.12, 0.16, 0.23)	(1.00, 1.00, 1.00)	(1.00, 1.25, 3.32)	
Surface area	(0.12, 0.15, 0.23)	(0.30, 0.80, 1.00)	(1.00, 1.00, 1.00)	

Table 6 Aggregated pairwise comparison of environmental and social criteria for solar FPV systems

Environmental and social criteria	Human activities	Distance to protected areas	Distance to forest area	Water pollution/marine effect
Human activities	(1.00, 1.00, 1.00)	(0.58, 0.73, 1.74)	(0.76, 1.18, 2.36)	(0.24, 0.35, 0.68)
Distance to protected areas	(0.57, 1.37, 1.72)	(1.00, 1.00, 1.00)	(1.47, 2.27, 4.58)	(0.36, 0.46, 1.17)
Distance to forest area	(0.42, 0.84, 1.32)	(0.22, 0.44, 0.68)	(1.00, 1.00, 1.00)	(0.16, 0.23, 0.47)
Water pollution/marine effect	(1.47, 2.89, 4.21)	(0.85, 2.17, 2.76)	(2.11, 4.37, 6.28)	(1.00, 1.00, 1.00)

Table 7         Aggregated pairwise           comparison of accessibility	Accessibility criteria	Distance to electrical grid	Distance to main roads	Distance from land
criteria for solar FPV systems	Distance to electrical grid	(1.00, 1.00, 1.00)	(3.41, 5.04, 7.06)	(2.24, 3.04, 5.54)
	Distance to main roads	(0.14, 0.20, 0.29)	(1.00, 1.00, 1.00)	(0.51, 0.68, 1.73)
	Distance from land	(0.18, 0.33, 0.45)	(0.58, 1.46, 1.97)	(1.00, 1.00, 1.00)

by following the four steps: (i) the determination of the range of data obtained; (ii) the detection of the maximum and minimum points; (iii) if available, the determination the buffer zone of each criterion from literature; and (iv) the completion of the scoring distribution. Even if the numbers of classifications seem different in the literature, the general preference is to use five classifications (Rahmat et al. 2017; Al Garni and Awasthi 2017; Noorollahi et al. 2016; Alkaradaghi et al. 2019; Genç et al. 2021; Elboshy et al. 2022; Yılmaz et al. 2023). The five classifications (from 0 to 10) are suitable to make the suitability index very low, low, meditate, high, and very high for different locations.

Table 8 Fuzzy weights and final weights of assessment criteria

Criteria	Fuzzy weights	Final weights
Technical criteria	(0.34, 0.62, 1.22)	
Global horizontal irradiance	(0.48, 0.77, 1.14)	0.468
Elevation	(0.09, 0.13, 0.26)	0.093
Surface area	(0.06, 0.11, 0.17)	0.066
Environmental and social criteria	(0.09, 0.18, 0.37)	
Human activities	(0.09, 0.16, 0.45)	0.033
Distance to protected areas	(0.11, 0.24, 0.56)	0.043
Distance to forest area	(0.05, 0.12, 0.27)	0.021
Water pollution/marine effect	(0.16, 0.49, 1.18)	0.087
Accessibility criteria	(0.08, 0.20, 0.37)	
Distance to electrical grid	(0.38, 0.66, 1.19)	0.125
Distance to main roads	(0.08, 0.14, 0.28)	0.028
Distance from land	(0.09, 0.21, 0.34)	0.036

# **Possible study areas**

Turkey has improved as a developing country in terms of renewable energy systems. Onshore wind and solar power plants have shown great improvement in the last decade. But there is not offshore energy application in Turkey since it has huge seas and water bodies (Genç et al. 2021). This study investigated the suitability of three lakes which are selected from water bodies for FPV power systems. Figure 1 shows the water bodies in Turkey and selected study areas named as Beysehir Lake, Tuz Lake, and Lake of Van. The reason for selecting these areas is to investigate the environmental impacts of different criteria while considering the same daylight zone.

# **Results and discussion**

This section presents the determined suitable or non-suitable region in the study areas based on the combination of GIS and fuzzy analytic hierarchy process (FAHP) results. Under the three main criteria, ten critical sub-criteria of the suitable site selection

Table 9The list of sub-criteriaand the corresponding units and	Main criteria	Sub-criteria	Unit	Reclassified/score	Importance value
suitability scores	C1. Technical	Global horizontal irradiance	kWh/m <sup>2</sup>	<1300 / <b>0</b> 1300-1400 / <b>2</b> 1400-1450 / <b>4</b> 1450-1500 / <b>6</b> >1550 / 1 <b>0</b>	0.468
		Elevation	m	> 2500 / 0 1500-2000 / 4 1000-1500 / 6 1000-500 / 8 > 500 / 10	0.093
		Surface area	<i>m</i> <sup>2</sup>	< 500 / <b>0</b> 500-1000 / <b>2</b> 1000- 1500 / <b>4</b> 1500-3000 / <b>6</b> > 4000 / <b>10</b>	0.066
	C2. Environmental	Dist. from forest areas	m	<200 / 0 200-800 / 2 800-1200 / 4 2000-3000 / 8 > 3000 / 10	0.021
		Dist. from protected areas	km	<5/0 5-10/2 10-15/4 15-20/6 >25/10	0.043
		Human activities	-		0.033
		Water pollution/marine effect	-		0.087
	C3. Accessibility	Dist. from electrical grid	km	> 50 / <b>0</b> 40–50 / <b>2</b> 30–40 / <b>4</b> 10–20 / <b>6</b> < 10 / <b>8</b>	0.125
		Dist. from main roads	km	> 50 / 0 40-50 / 2 30-40 / 4 10-20 / 8 < 10 / 10	0.028
		Dist. from land	m	<100 / 0 100-200 / 2 200-300 / 4 300-400 / 6 >500 / 10	0.036

The significance of the bold emphasis increasing suitability scores ranging from 0 to 10

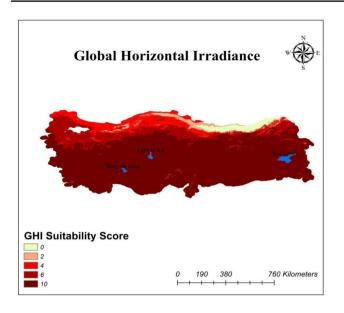


Fig. 2 Global horizontal irradiance distribution map

for FPV systems were considered. According to FAHP results, global horizontal irradiance (GHI) criteria was determined as the most important restriction for the potential FPV applications. Therefore, the technical impact has more critical importance than environmental and accessibility criteria. These weights obtained by FAHP analysis showed that the investigation of technical criteria for FPV systems is a vital step to be done by energy planners or engineers.

According to weights of each sub-criterion (except for human activities and marine effect), all map layers were overlaid in GIS. The resulting final suitability map is presented in Fig. 9 with suitability scores for each lake. The results show that Beysehir Lake has approximately 273 km<sup>2</sup> region suitable for FPV, whereas the most suitable region covers an area of 1159 km<sup>2</sup> in Van Lake. Lake of Tuz has about 144 km<sup>2</sup> suitable regions which consist of 26% of the surface area of Lake of Tuz. Of the most suitable regions with the total area of lakes, the Beysehir Lake had the highest value with nearly 52%. Therefore, Beysehir Lake could be a good area for the first FPV application in Turkey.

#### **Application of FAHP**

In this study, the criteria identified for the installment of FPV systems were evaluated by eight experts with at least 2 years of experience in the field of solar energy. Six of the experts majored in energy systems engineering, while the other two majored in environmental engineering. After these experts individually filled the pairwise comparison matrices using linguistic terms, these terms were converted into corresponding triangular fuzzy numbers and aggregated while analyzing their consistency. Tables 4, 5, 6, and 7 show the aggregated version of pairwise comparison matrices for main criteria, technical criteria, environmental-social criteria, and accessibility criteria, respectively. After Table 4, 5, 6, and 7 were constructed, the steps of FAHP were implemented and the fuzzy weights of these criteria and subcriteria were calculated as given in Table 8. Then, these fuzzy weights, represented with TFNs, were defuzzied and final weights of these sub-criteria were obtained. The final weights are presented in Table 8, and according to this table, the GHI was found as the most important sub-criteria with nearly 0.47, while the restriction of human activities had the lowest importance weight. These final weights were used as input in GIS to evaluate different lakes in Turkey with respect to their suitability for FPV systems. Even though the map layers could not be obtained for human activities and possible negative effects to marine due to the lack of proper data for these restrictions, based on the FAHP results, they do not affect the results dramatically since the total importance weight of both criteria is about 0.12.

#### Criteria assessment and data sources

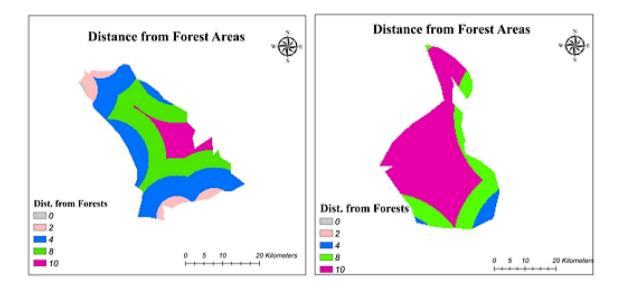
This study considers the technical, environmental, and social as well as accessibility criteria as main criteria. Also, ten sub-criteria under main criteria were examined and discussed for their possible effects on FPV systems. Table 9 demonstrates the used main/sub-criteria, reclassified/score, and importance values that are used in GIS. To examine the effect of these sub-criteria, proper and updated data sources such as Global Solar Atlas (2020), Copernicus Land Monitoring (2018), OpenStreet (2022), Turkey Electric Transmission Company (TEIAS 2019), and Natura (2000) were utilized.

**GHI** The potential assessment for energy power plants is very critical. For the PV systems, GHI is the common input to assess the potential impact of sunlight (Nebey et al. 2020). In the study, the importance weight of GHI sub-criterion is provided in Table 8, and the assessment of different regions with respect to GHI is demonstrated in Fig. 2. Distribution score of GHI for study areas can be seen as similar to each other.

**Distance from forest areas** One of the considerable subcriteria for FPV systems was the distance from forest areas. Shadow effects of forests could affect solar performance negatively (Venkata 2007). Reclassification of distance from forest regions was determined considering maximum and minimum distance values. Suitability scores based on distance values are explained in Table 9, and suitability maps of study areas with respect to distance from forests are shown in Fig. 3.

**Distance from main roads** Accessibility evaluation for energy power plants is very important from installation to maintenance-operation periods (Genç 2021). Therefore, the necessary data was taken from OpenStreet and proceeded with GIS. Suitability scores depending on distance from main roads are provided in Table 9, and maps of the lakes showing the distance from main roads are presented in Fig. 4.

**Distance from main land** Due to PV systems being highcost investments and consisting of valuable products, these systems must be protected from threats. Although solar power plants were protected by using a fence on the land application, building a fence system for floating solar plants is difficult (Nebey et al. 2020). Therefore, FPV systems must be located at a certain distance to prevent the possible threats. The reclassification for distance from land is presented in Table 9, and maps showing the created layers based on distance from land are shown in Fig. 5.



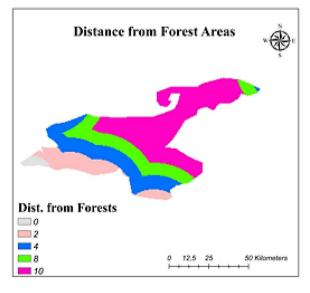
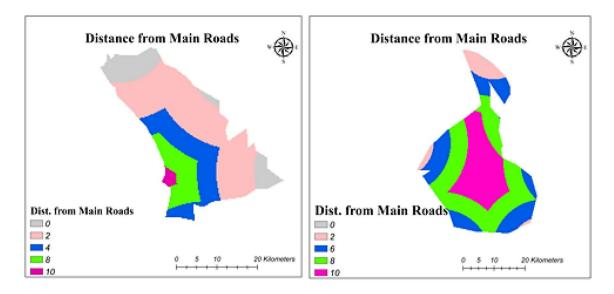


Fig. 3 Distance from forest areas maps



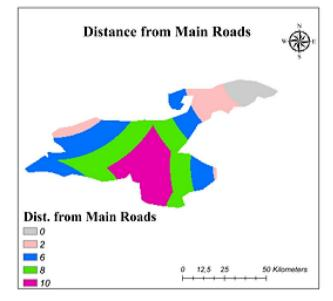


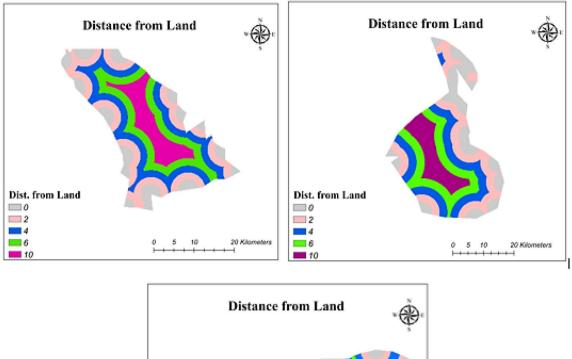
Fig. 4 Distance from main road maps

**Distance from electrical grid** Energy transmission processes are also significant for energy production. In the selection of appropriate areas for floating energy power plants, planning for energy transmission is a topic to work on. This study investigated the distance from the electrical grid to prevent high energy losses. Based on Turkey's electricity grid data, suitability maps for three lakes are constructed as given in Fig. 6.

**Distance from protected areas** Protected or designated areas, which were determined by national and international council, cannot use a different purpose (Genç et al. 2021). Turkey could be expressed as a rich country because of the presence of natural beauty. Therefore, the investigation

of the effect of protected areas should be made. By using the protected areas in the vicinity of study areas, the reclassification process was completed and maps showing suitability index with respect to distance from protected areas are presented in Fig. 7.

**Elevation** The assessment of the elevation levels for PV systems is necessary to provide high production performance. In the high levels of land, the temperature gets colder, causing the reduction in the energy produced with PV systems (Venkata 2007). In this study, the effect of elevation on PV systems was investigated as well. Reclassification based on elevation is indicated in Table 8, and maps showing suitability with respect to elevation are given in Fig. 8.



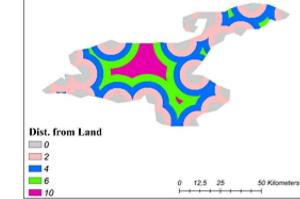


Fig. 5 Reclassification of distance from land

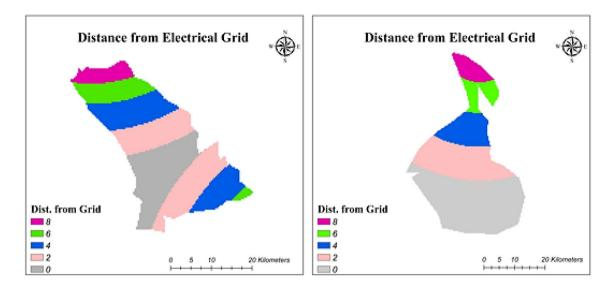
Human activities This sub-criterion represents the possible negative impacts of humans on FPV. In Turkey, it is known that fishing on lakes and picnic activities around the lakes are common. Therefore, some security-related problems could be caused by humans who do other activities in the vicinity of the FPV.

Water pollution/marine effect The FPV systems could cause water pollution during its lifetime (more than 20 years) due to its components such as metals, steel, and aluminum (Aman et al. 2015). It is known that water pollution negatively affects marine life

which covers the lives of many species. Moreover, the installments of materials on the water surface and ground-mounted equipment can affect the spawning and breeding regions as well as private habitat area (Claus and Lopez 2022).

#### Investigation of excluded restrictions

Activities with crowd participation, fishing, or picnic organizations at lakesides may negatively affect FPV systems for security reasons. As a result of the FAHP method, the weight of human activities restriction is found 0.033



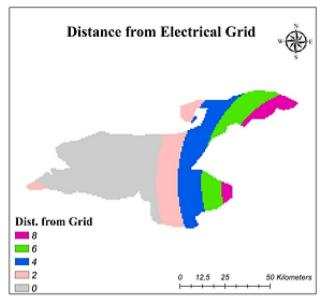
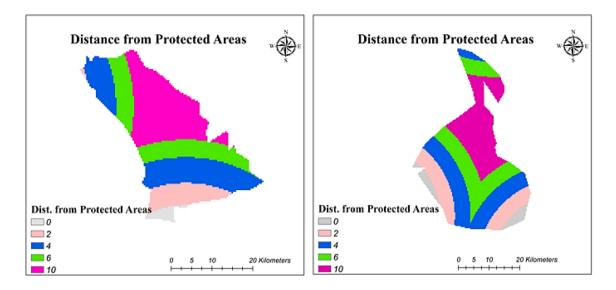


Fig. 6 Reclassification of distance from electrical grid

which is quite low. The reason for this low weight is that adverse human activities towards PV systems are considered unlikely. Even though the authors intended to take this sub-criterion into account in the process of evaluating suitable regions for FPV systems, as they considered that buffer zones should be determined to prevent negative impact, the study had to exclude the human activities restriction from the resulting map due to lack of the assumption related to buffer distances. In addition to human activities, the water pollution and marine effect can be considered as a critical point due to the mechanical structures of PV panels or montage equipment. According to FAHP results, the weight of this sub-criteria is 0.087. As with human activities, there was no assumption on buffer distance and there is no exact or approximate value on the effects of the FPV system on water pollution and marine life. The lack of information in this area caused this sub-criterion to be excluded from the



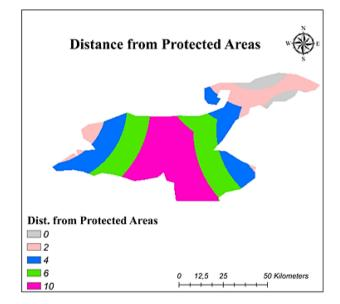
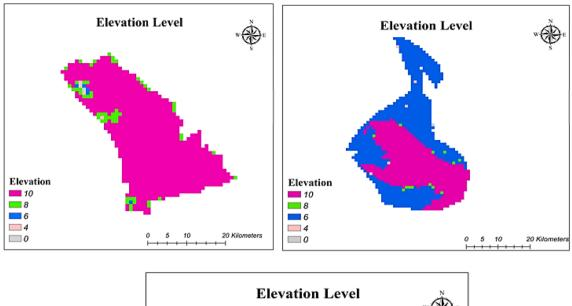


Fig. 7 Distance from natural protected areas reclassified

study. These three lakes were evaluated using sub-criteria other than these two sub-criteria that had to be removed, and the maps given in Fig. 9 showing the overall suitability were obtained.

# **Conclusions and future work**

This study provided a methodology to determine the best location for the installment of FPV systems on lakes. The criteria set consisted of technical, environmental-social, and accessibility criteria with the identified ten sub-criteria. To measure the significance of each sub-criterion, the FAHP method was used. According to this MCDM structure, GHI constraint, which was a technical sub-criterion, was determined as the most important sub-criteria. Then, maps showing the evaluations of the study areas with respect to these sub-criteria have been created in ArcGIS software. By using the outputs of the FAHP method, which are sub-criteria weights, as inputs in GIS, the resulting maps showing the overall suitability layers for each study area were obtained.



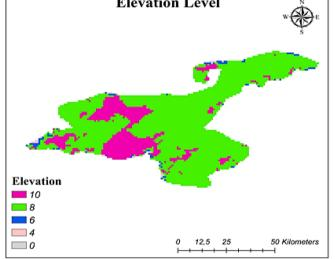
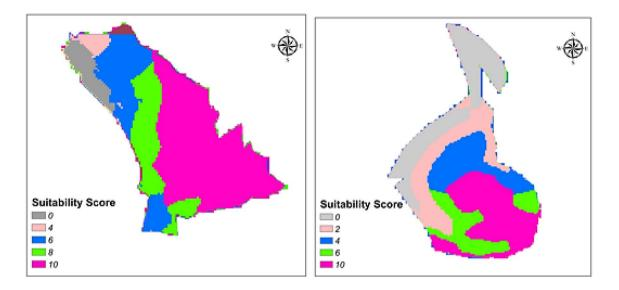


Fig. 8 Elevation level reclassified

According to maps showing overall suitability, the most appropriate lake for the installment of FPV systems has been determined as Beysehir Lake in terms of the proportion of the suitable area. As Turkey has a number of water bodies, the FPV systems are considerably important to produce the energy from renewables. Therefore, this study could be seen as a comprehensive guide to determine the most suitable regions for FPV system investments. For the regional assessments, the detected criteria set can change based on the requirements.

In addition to the findings above, the methodology itself is important in this study since after the prepared questionnaire was filled by asking the experts in this field, their answers were then examined with a comprehensive analytical model for better accuracy. Therefore, this allows researchers to take full advantage of the methodology and can bring this analytical model closer to many researchers for different problems.

In future studies, the excluded restrictions, human activities, and water pollution/marine effect will be investigated for the determined regions. To measure the potential impact of these restrictions, long-term observations and survey studies are planned.



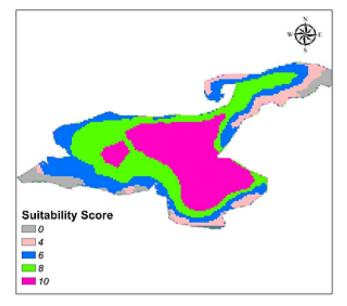


Fig. 9 Overall suitability maps

Acknowledgements The authors would like to acknowledge the experts' opinion at the Training School held in the Netherlands on "Potential of monitoring tools, advanced operation and maintenance practice for security and predictability of PV performance." This initiative was funded by CA16235 EU COST Performance and Reliability of Photovoltaic Systems: Evaluation of Large Scale of Monitoring Data (PEARL-PV) supported by COST (European Cooperation in Science and Technology), www.cost.eu.

Author contribution FK: study conception and design, GIS analysis, writing, and editing. KK: study design, writing, supervision, writing—reviewing. EI: FAHP analysis and writing.

**Funding** Open access funding provided by the Scientific and Technological Research Council of Türkiye (TÜBİTAK).

**Data availability** The datasets used during the present study are available from the corresponding author upon reasonable request.

#### **Declarations**

**Ethics approval and consent to participate** We declare that we have used answers from questionnaires that have been asked to eight experts who participated in CA16235 of EU COST.

**Consent for publication** We do not have any individual person's data in any form.

Competing interests The authors declare no competing interests.

**Open Access** This article is licensed under a Creative Commons Attribution 4.0 International License, which permits use, sharing, adaptation, distribution and reproduction in any medium or format, as long as you give appropriate credit to the original author(s) and the source, provide a link to the Creative Commons licence, and indicate if changes were made. The images or other third party material in this article are included in the article's Creative Commons licence, unless indicated otherwise in a credit line to the material. If material is not included in the article's Creative Commons licence and your intended use is not permitted by statutory regulation or exceeds the permitted use, you will need to obtain permission directly from the copyright holder. To view a copy of this licence, visit http://creativecommons.org/licenses/by/4.0/.

# References

- Aghaloo K, Ali T, Chiu YR, Sharifi A (2023) Optimal site selection for the solar-wind hybrid renewable energy systems in Bangladesh using an integrated GIS-based BWM-fuzzy logic method. Energy Convers Manage 283:116899
- Akinci H, Özalp AY (2022) Optimal site selection for solar photovoltaic power plants using geographical information systems and fuzzy logic approach: a case study in Artvin, Turkey. Arab J Geosci 15(9):857
- Al Garni HZ, Awasthi A (2017) Solar PV power plant site selection using a GIS-AHP based approach with application in Saudi Arabia. Appl Energy 206:1225–1240
- Ali S, Stewart RA, Sahin O, Vieira AS (2023) Integrated GIS-AHPbased approach for off-river pumped hydro energy storage site selection. Appl Energy 337:120914
- Alkaradaghi K, Ali SS, Al-Ansari N, Laue J, Chabuk A (2019) Landfill site selection using MCDM methods and GIS in the Sulaimaniyah Governorate, Iraq. Sustainability 11(17):4530
- Al-Shammari S, Ko W, Al Ammar EA, Alotaibi MA, Choi HJ (2021) Optimal decision-making in photovoltaic system selection in Saudi Arabia. Energies 14(2):357
- Aman MM, Solangi KH, Hossain MS, Badarudin A, Jasmon GB, Mokhlis H, Bakar AHA, Kazi SN (2015) A review of Safety, Health and Environmental (SHE) issues of solar energy system. Renew Sust Energ Rev 41:1190–1204
- Asakereh A, Soleymani M, Sheikhdavoodi MJ (2017) A GIS-based Fuzzy-AHP method for the evaluation of solar farms locations: case study in Khuzestan province, Iran. Solar Energy 155:342–353
- Behzadian M, Kazemzadeh RB, Albadvi A, Aghdasi M (2010) PRO-METHEE: a comprehensive literature review on methodologies and applications. Eur J Oper Res 200(1):198–215
- Buckley JJ (1985) Fuzzy hierarchical analysis. Fuzzy Sets Syst 17(3):233–247
- Caceoğlu E, Yildiz HK, Oğuz E, Huvaj N, Guerrero JM (2022) Offshore wind power plant site selection using analytical hierarchy process for Northwest Turkey. Ocean Eng 252:111178
- Cebi S, Ilbahar E (2021) The fuzzy analytical hierarchy process: Buckley AHP and its application to project risk management. In: fuzzy multi-criteria decision-making methods MS Excel and Software Solutions applications. Nobel Yayın [in Turkish] pp 28–47
- Charabi Y, Gastli A (2011) PV site suitability analysis using GIS-based spatial fuzzy multi-criteria evaluation. Renew Energy 36(9):2554–2561

- Chen SJ, Hwang CL (1992) Fuzzy multiple attribute decision making methods. In Fuzzy multiple attribute decision making (pp. 289–486). Springer, Berlin, Heidelberg
- Claus R, López M (2022) Key issues in the design of floating photovoltaic structures for the marine environment. Renew Sustain Energy Rev 164:112502
- Colak HE, Memisoglu T, Gercek Y (2020) Optimal site selection for solar photovoltaic (PV) power plants using GIS and AHP: a case study of Malatya Province, Turkey. Renew Energy 149:565–576
- Copernicus Land Monitoring (2018) https://land.copernicus.eu/paneuropean/corine-land-cover/clc2018
- De Marco A, Petrosillo I, Semeraro T, Pasimeni MR, Aretano R, Zurlini G (2014) The contribution of utility-scale solar energy to the global climate regulation and its effects on local ecosystem services. Glob Ecol Conserv 2:324–337
- Demir A, Dinçer AE, Yılmaz K (2023) A novel method for the site selection of large-scale PV farms by using AHP and GIS: a case study in İzmir, Türkiye. Sol Energy 259:235–245
- Dehshiri SSH, Firoozabadi B (2023) A novel four-stage integrated GIS based fuzzy SWARA approach for solar site suitability with hydrogen storage system. Energy 278:127927
- Di Grazia S, Tina GM (2023) Optimal site selection for floating photovoltaic systems based on geographic information systems (GIS) and multi-criteria decision analysis (MCDA): a case study. Int J Sustain Energy 43(1):2167999
- Dhunny AZ, Doorga JRS, Allam Z, Lollchund MR, Boojhawon R (2019) Identification of optimal wind, solar and hybrid wind-solar farming sites using fuzzy logic modelling. Energy 188:116056
- Doljak D, Stanojević G (2017) Evaluation of natural conditions for site selection of ground-mounted photovoltaic power plants in Serbia. Energy 127:291–300
- Elboshy B, Alwetaishi M, Aly RM, Zalhaf AS (2022) A suitability mapping for the PV solar farms in Egypt based on GIS-AHP to optimize multi-criteria feasibility. Ain Shams Eng J 13(3):101618
- Eshra NM, Amin I (2020) Hybrid floating power station driven by renewable energy for Saudi Arabia coastal areas. In 2020 International Conference on Electrical, Communication, and Computer Engineering (ICECCE) (pp. 1–6). IEEE
- Gasparatos A, Doll CN, Esteban M, Ahmed A, Olang TA (2017) Renewable energy and biodiversity: implications for transitioning to a green economy. Renew Sustain Energy Rev 70:161–184
- Genç MS, Karipoğlu F, Koca K, Azgın ŞT (2021) Suitable site selection for offshore wind farms in Turkey's seas: GIS-MCDM based approach. Earth Sci Inf 14(3):1213–1225
- Georgiou A, Skarlatos D (2016) Optimal site selection for sitting a solar park using multi-criteria decision analysis and geographical information systems. Geosci Instrum Methods Data Syst 5(2):321–332
- Gil-García IC, Ramos-Escudero A, García-Cascales MS, Dagher H, Molina-García A (2022) Fuzzy GIS-based MCDM solution for the optimal offshore wind site selection: the Gulf of Maine case. Renew Energy 183:130–147

Global Solar Atlas (2020) https://globalsolaratlas.info/map

- Günen MA (2021) A comprehensive framework based on GIS-AHP for the installation of solar PV farms in Kahramanmaraş, Turkey. Renew Energy 178:212–225
- Gunerhan H, Hepbasli A, Giresunlu U (2008) Environmental impacts from the solar energy systems. Energy Sources A: Recovery Util Environ Eff 31(2):131–138
- Hooshangi N, Gharakhanlou NM, Razin SRG (2023) Evaluation of potential sites in Iran to localize solar farms using a GIS-based Fermatean Fuzzy TOPSIS. J Clean Prod 384:135481

- Hsieh TY, Lu ST, Tzeng GH (2004) Fuzzy MCDM approach for planning and design tenders selection in public office buildings. Int J Project Manage 22(7):573–584
- Hwang CL, Yoon K (1981) Multiple attribute decision making: a state of the art survey. Lecture notes in economics and mathematical systems, 186(1)
- Islam MR, Aziz MT, Alauddin M, Kader Z, Islam MR (2023) Sites suitability assessment for solar power plants in Bangladesh: a GIS-based analytical hierarchy process (AHP) and multi-criteria decision analysis (MCDA) approach. Renew Energy 119595
- Kermagoret C, Levrel H, Carlier A, Ponsero A (2016) Stakeholder perceptions of offshore wind power: a fuzzy cognitive mapping approach. Soc Nat Resour 29(8):916–931
- Laarhoven PJM, Pedrycz W (1983) A fuzzy extension of Saaty's priority theory, fuzzy sets and systems. Fuzzy Sets and Systems 11:1–3
- Natura, Environment, Natural Designated Regions (2000) https://ec. europa.eu/environment/nature/natura2000/index\_en.htm
- Nebey AH, Taye BZ, Workineh TG (2020) GIS-based irrigation dams potential assessment of floating solar PV system. J Energy 2020
- Noorollahi Y, Yousefi H, Mohammadi M (2016) Multi-criteria decision support system for wind farm site selection using GIS. Sustain Energy Technol Assess 13:38–50
- Nyoni KJ, Maronga A, Tuohy PG, Shane A (2021) Hydro-connected floating PV renewable energy system and onshore wind potential in Zambia. Energies 14(17):5330
- Oliveira-Pinto S, Stokkermans J (2020) Assessment of the potential of different floating solar technologies–overview and analysis of different case studies. Energy Convers Manage 211:112747
- OpenStreetMap (2022) https://www.openstreetmap.org/#map=8/38. 307/26.367&layers
- Owusu PA, Asumadu-Sarkodie S (2016) A review of renewable energy sources, sustainability issues and climate change mitigation. Cogent Eng 3(1):1167990
- Öztürk S, Karipoğlu F (2022a) Determining suitable container ports for offshore wind farms based on geographical information systemanalytic hierarchy process: a case study of Marmara Sea. Arab J Geosci 15(1):1–12
- Öztürk S, Karipoğlu F (2022b) Investigation of the best suitable method for wind turbine blade waste management by using GIS and FAHP: Turkey case. Environ Sci Pollut Res 30:15020–15033
- Pouran HM (2018) From collapsed coal mines to floating solar farms, why China's new power stations matter. Energy Policy 123:414–420
- Raza MA, Yousif M, Hassan M, Numan M, Kazmi SAA (2023) Site suitability for solar and wind energy in developing countries using combination of GIS-AHP; a case study of Pakistan. Renew Energy 206:180–191
- Redón-Santafé M, Ferrer-Gisbert PS, Sánchez-Romero FJ, Torregrosa Soler JB, FerranGozalvez JJ, Ferrer Gisbert CM (2014) Implementation of a photovoltaic floating cover for irrigation reservoirs. J Clean Prod 66:568–570
- Rekik S, El Alimi S (2023) Optimal wind-solar site selection using a GIS-AHP based approach: a case of Tunisia. Energy Convers Manag: X 18:100355
- Roy B (1968) Classement et choix en présence de points de vue multiples. Revue Française D'informatique Et De Recherche Opérationnelle 2(8):57–75
- Rudolph D (2014) The resurgent conflict between offshore wind farms and tourism: underlying storylines. Scott Geogr J 130(3):168–187
- Ruiz HS, Sunarso A, Ibrahim-Bathis K, Murti SA, Budiarto I (2020) GIS-AHP multi criteria decision analysis for the optimal location of solar energy plants at Indonesia. Energy Rep 6:3249–3263
- Saaty TL (1977) A scaling method for priorities in hierarchical structures. J Math Psychol 15(3):234–281
- Saaty TL (2004) Decision making—the analytic hierarchy and network processes (AHP/ANP). J Syst Sci Syst Eng 13(1):1–35

- Saaty TL (2008) Decision making with the analytic hierarchy process. Int J Qual Serv Sci 1(1):83–98
- Sabo ML, Mariun N, Hizam H, Radzi MAM, Zakaria A (2016) Spatial energy predictions from large-scale photovoltaic power plants located in optimal sites and connected to a smart grid in Peninsular Malaysia. Renew Sustain Energy Rev 66:79–94
- Sahu A, Yadav N, Sudhakar K (2016) Floating photovoltaic power plant: a review. Renew Sustain Energy Rev 66:815–824
- Sambiani K, Lare Y, Zanguina A, Narra S (2023) Location-allocation combining fuzzy analytical hierarchy process for waste to energy facilities siting in developing urban areas: The case study of Lom. Togo. Heliyon 9:e19767
- Sánchez-Lozano JM, Teruel-Solano J, Soto-Elvira PL, García-Cascales MS (2013) Geographical information systems (GIS) and multicriteria decision making (MCDM) methods for the evaluation of solar farms locations: case study in south-eastern Spain. Renew Sustain Energy Rev 24:544–556
- Sanchez RG, Kougias I, Moner-Girona M, Fahl F, Jäger-Waldau A (2021) Assessment of floating solar photovoltaics potential in existing hydropower reservoirs in Africa. Renew Energy 169:687–699
- Singh AK, Boruah D, Sehgal L, Ramaswamy AP (2019) Feasibility study of a grid-tied 2MW floating solar PV power station and e-transportation facility using 'SketchUp Pro' for the proposed smart city of Pondicherry in India. J Smart Cities 2(2):49–59
- Song B, Kang S (2016) A method of assigning weights using a ranking and nonhierarchy comparison. Adv Decision Sci 2016:8963214
- Spencer RS, Macknick J, Aznar A, Warren A, Reese MO (2018) Floating photovoltaic systems: assessing the technical potential of photovoltaic systems on man-made water bodies in the continental United States. Environ Sci Technol 53(3):1680–1689
- Taoufik M, Fekri A (2023) A GIS-based multi-criteria decisionmaking approach for site suitability analysis of solar-powered hydrogen production in the Souss-Massa Region, Morocco. Renewable Energy Focus 46:385–401
- Turkey Electric Transmission Company (n.d.) https://www.teias. gov.tr/
- Tzeng GH, Huang JJ (2011) Multiple attribute decision making: methods and applications. CRC Press
- Vasileiou M, Loukogeorgaki E, Vagiona DG (2017) GIS-based multi-criteria decision analysis for site selection of hybrid offshore wind and wave energy systems in Greece. Renew Sustain Energy Rev 73:745–757
- Venkata Rao R (2007) Vendor selection in a supply chain using analytic hierarchy process and genetic algorithm methods. Int J Serv Oper Manag 3(3):355–369
- Yılmaz K, Dinçer AE, Ayhan EN (2023) Exploring flood and erosion risk indices for optimal solar PV site selection and assessing the influence of topographic resolution. Renewa Energy 216:119056
- Walston LJ Jr, Rollins KE, LaGory KE, Smith KP, Meyers SA (2016) A preliminary assessment of avian mortality at utilityscale solar energy facilities in the United States. Renew Energy 92:405–414
- World Bank (2019) Where sun meets water: floating solar handbook for practitioners. World Bank Group ESMAP and SERIS, Washington DC, USA
- Wu Y, Geng S, Zhang H, Gao M (2014) Decision framework of solar thermal power plant site selection based on linguistic Choquet operator. Appl Energy 136:303–311
- Yun-na W, Yi-sheng Y, Tian-tian F, Li-na K, Wei L, Luo-jie F (2013) Macro-site selection of wind/solar hybrid power station based on ideal matter-element model. Int J Electr Power Energy Syst 50:76–84

- Zadeh LA, Klir GJ, Yuan B (1996) Fuzzy sets, fuzzy logic, and fuzzy systems: selected papers. Advances in Fuzzy Systems-Application and Theory (Vol. 6). World Scientific
- Zavadskas EK, Turskis Z, Antucheviciene J, Zakarevicius A (2012) Optimization of weighted aggregated sum product assessment. Elektronika Ir Elektrotechnika 122(6):3–6
- Zhou X, Huang Z, Wang H, Yin G, Bao Y, Dong Q, Liu Y (2022) Site selection for hybrid offshore wind and wave power plants using

a four-stage framework: a case study in Hainan, China. Ocean & Coastal Manag 218:106035

**Publisher's Note** Springer Nature remains neutral with regard to jurisdictional claims in published maps and institutional affiliations.